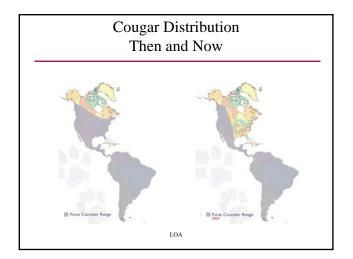
Cougar Corridors and Bay Area Regional Planning



Sierra Azul Wildlife Connectivity Workshop 11 October 2006 Michele Korpos – Live Oak Associates, Inc. LOA

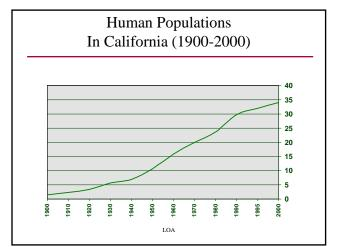


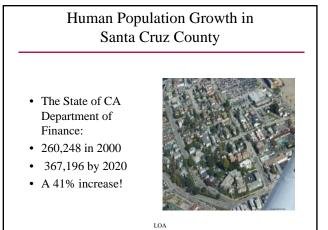
<text><list-item><list-item><list-item><list-item></table-row></table-row></table-row></table-row></table-row></table-row></table-row></table-row></table-row></table-row></table-row></table-row></table-row></table-row></table-row></table-row></table-row></table-row></table-row></table-row></table-row></table-row></table-row></table-row></table-row></table-row></table-row></table-row></table-row>

Potential Cougar Habitat in the Santa Cruz Mountains

- The Santa Cruz Mountains comprise 1400 mi² 74 miles long In 2000, 258 mi² potential lion habitat (only 130 of core) in Santa Cruz County (445 mi²)
- Area of potential habitat in other counties unknown
- Is there enough at present to support a viable population for 100 years without immigration?

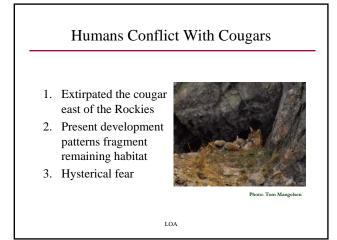
LOA









LOA









- Juveniles disperse between 15 to 22 months of age
- Males may roam up to 35 miles to find their own home range



Photo: Rocky Spence

LOA

Regional Planning -What Needs to Happen

- Open Space
- We need to identify viable movement corridors
- We need to connect core habitat areas to one another
- We need to secure corridors and appropriate buffers BEFORE tract housing and commercial developments are signed off on.



LOA

The Scream of Nature

"... and I stood there trembling with anxiety – and I sensed an infinite scream passing through nature.

Edvard Munch

